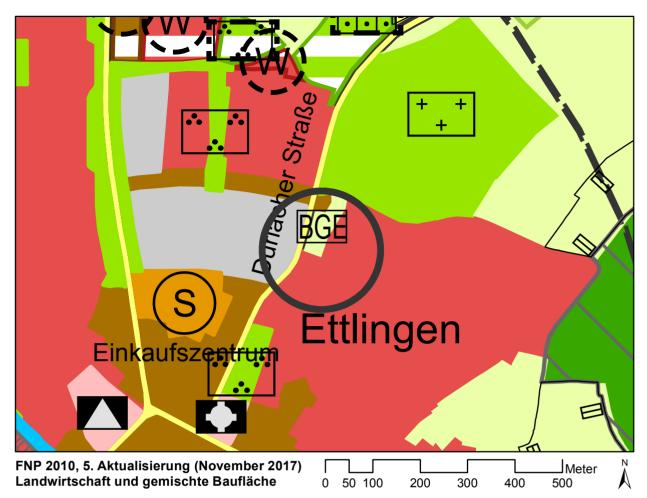
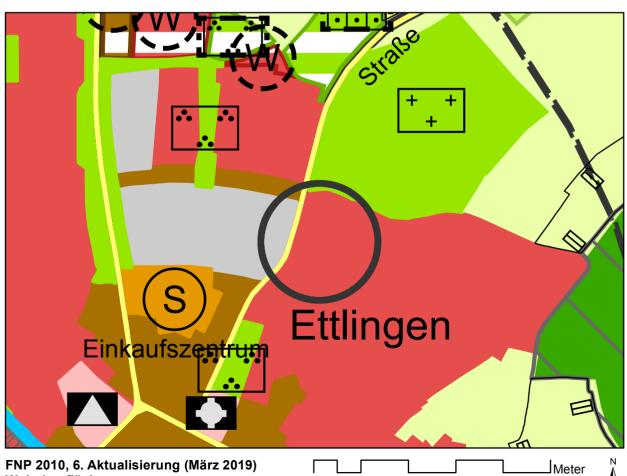


Wohnbaufläche



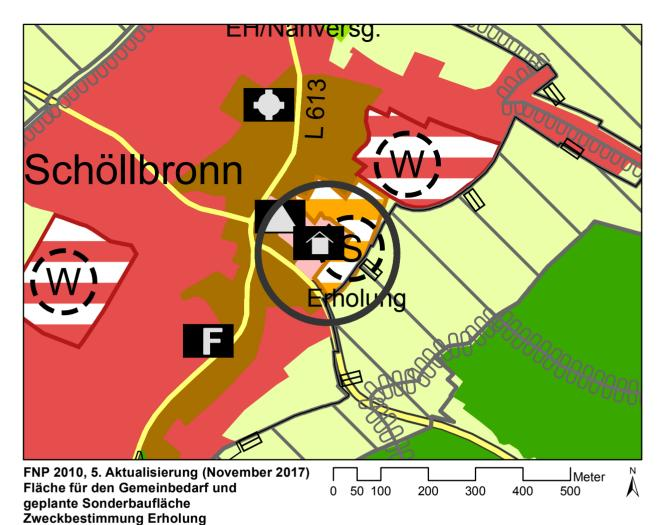


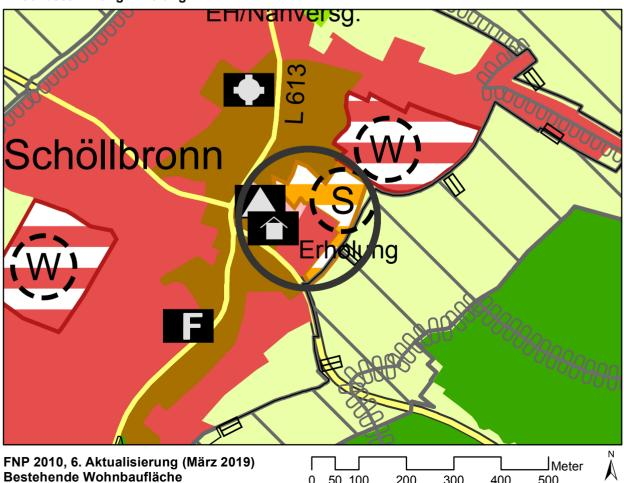
0 50 100

200

300

400





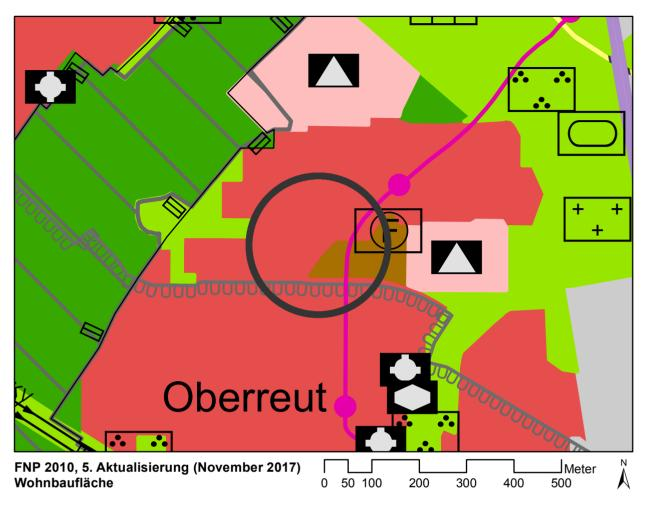
50 100

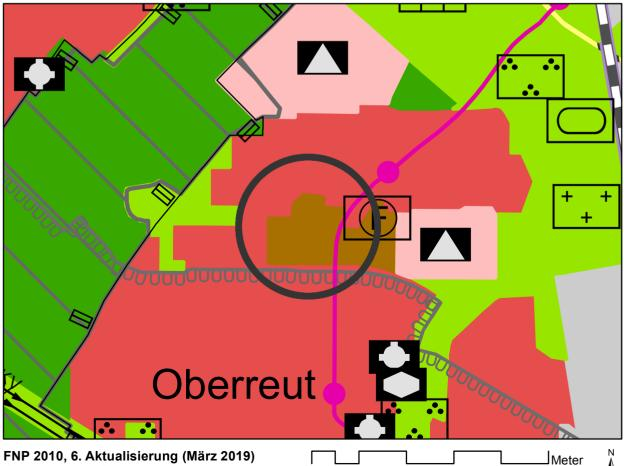
200

300

400

Gemischte Baufläche



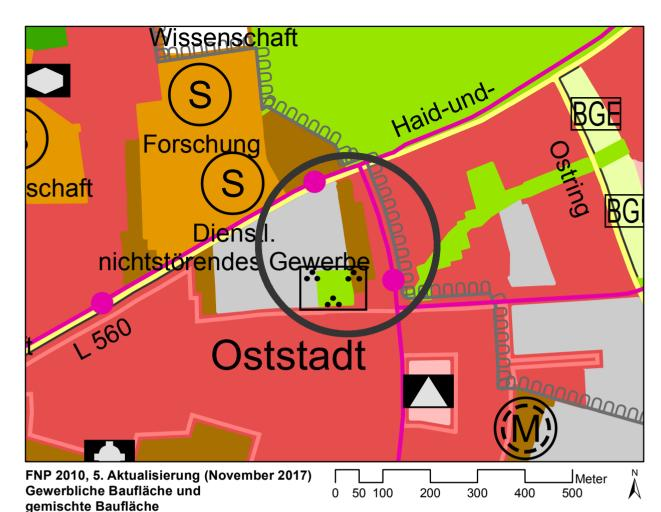


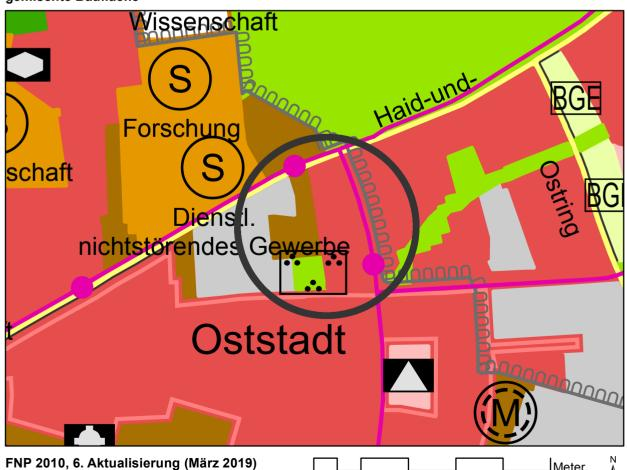
0 50 100

200

300

400





0 50 100

200

300

400


Wohnbaufläche und gemischte Baufläche

J_{Meter}

FNP 2010, 5. Aktualisierung (November 2017)

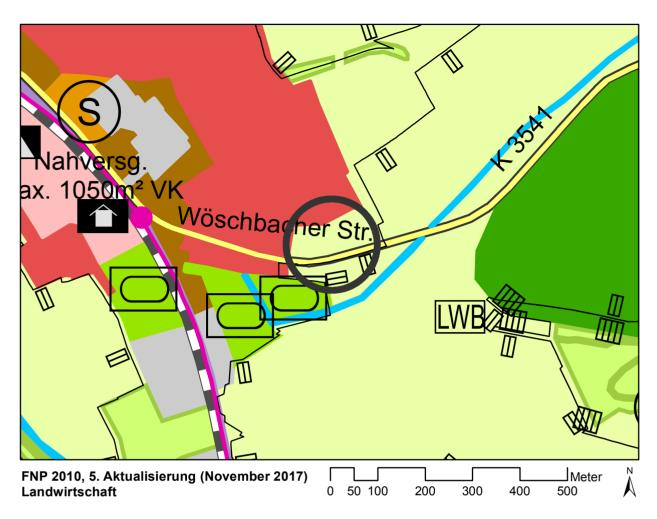
Grünfläche ohne Zweckbestimmung

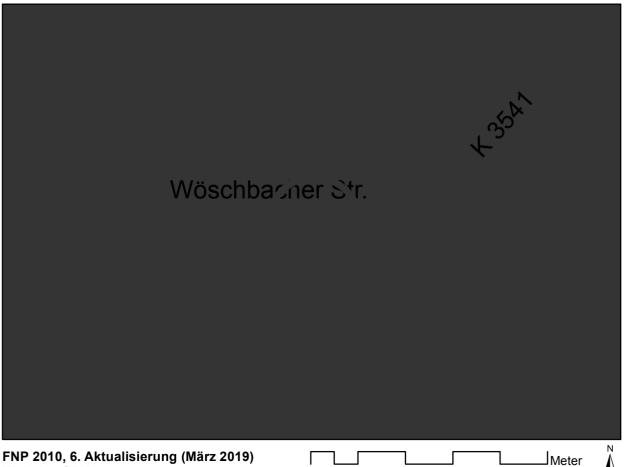
O 50 100 200 300 400 500



FNP 2010, 6. Aktualisierung (März 2019) Gemischte Baufläche

Wohnbaufläche



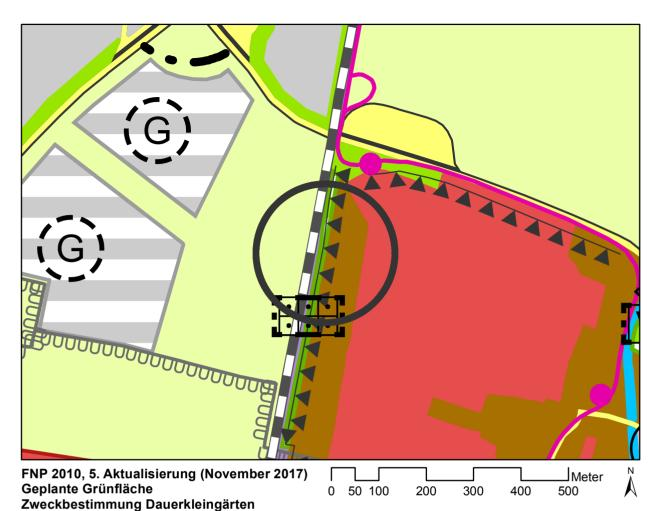


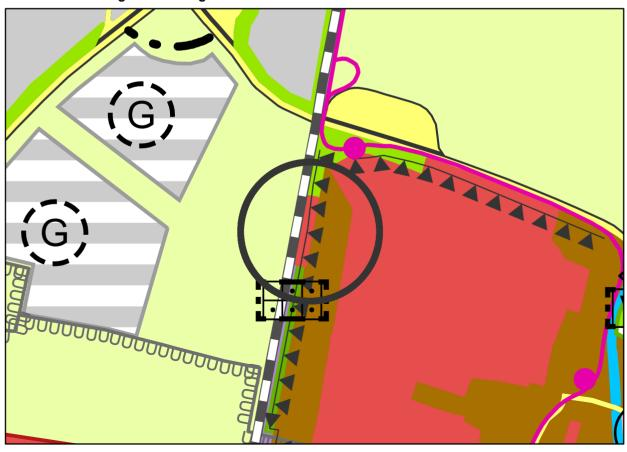
0 50 100

200

300

400





0 50 100

200

300

400

J_{Meter}

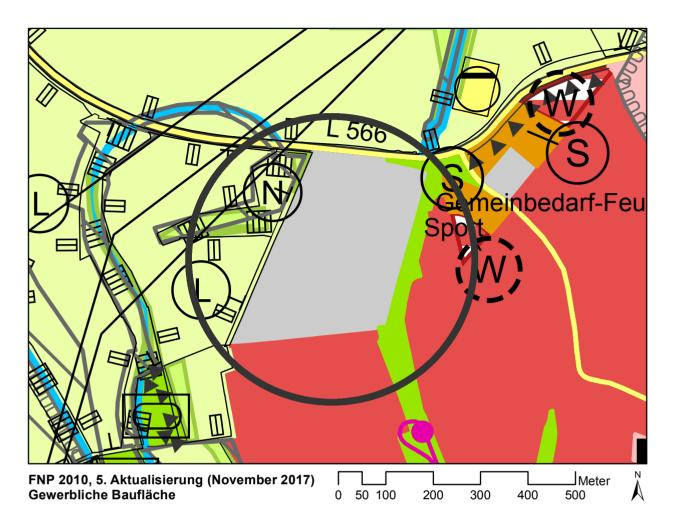
500

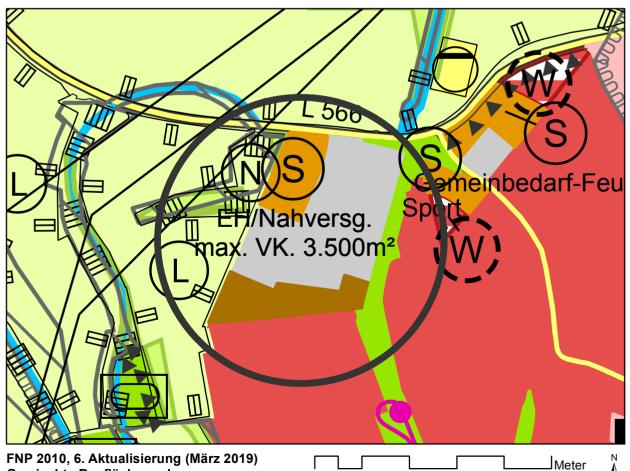
FNP 2010, 6. Aktualisierung (März 2019)

Bestehende Wohnbaufläche

Gemischte Baufläche und

Sonderbaufläche Zweckbestimmung Handel





0 50 100

200

300

400